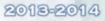
Cross Country Ski and Snowstoe Huide

Over 60 Ski TRAILS & Dozens of Snowshoe Hikes

Norwiski.com



GROOMED CROSS-COUNTRY SKI TRAILS • 130 miles

scover

for the active sportsperson

or the quiet enthusiast.

Ve know how to do Winter

> SNOWSHOEING • Marked trails, 400,000 acres of public lands

DOWNHILL SKIING & SNOWBOARDING • 11 runs, chairlift & rope tow at Mt. Ashwabay

SNOWMOBILING • Bayfield County offers more than 600 miles of groomed trails

DOG SLED TRAILS • 75 miles

EXPLORE THE SPECTACULAR APOSTLE ISLANDS ICE CAVES
 TAKE THE ICE ROAD OVER LAKE SUPERIOR TO MADELINE ISLAND
 SLEDDING • ICE SKATING • GUIDED ICE FISHING

FOR LODGING AND INFORMATION, GO TO BAYFIELD.ORG OR CALL 800-447-4094



Make a

beauty!



- Ski & Snowshoe Trail
- Penokee Mountain Ski Trail
- Northern Great Lakes Visitor Center Snowshoe Trail
- Shopping, Dining, Lodging, & "Follow The Mural Brick Road" in Ashland County www.muralbrickroad.com

FREE Ashland County Visitor Guide www.travelashlandcounty.com 800-284-9484

a winter wonderland that holds it all,

American Birkebeiner Ski Foundation America's Best Value Inn • ABR Trails • AmericInn Ashland County • Backroads Coffee & Tea **Bayfield Chamber of Commerce Bayfield County Tourism Chippewa County Tourism • Cresthill Resort** Delta Diner • Garmisch Resort • H&R Block Hayward Lakes Visitor & Convention Bureau Ideal Market & Rivers Eatery King Realty • Mogasheen Resort Mt. Ashwabay Outdoor Education Foundation New Moon Ski Shop Polk County Information Center • Riverside Motel The Ranch • This Way, LLC Western Upper Peninsula Convention and Visitor's Bureau • Woodland Development Realty

ur ädvertisers

DON.SI

COUA

SCONST

HBURN COUNTY northwoods in every direction Forest. Lakes. A

OUTHERE

Cross Country Ski and Snowshoe Guide

Northwest Wisconsin is a region rich in Nordic skiing tradition and history and blessed with some of the best cross country ski trails in the country. Not only are there literally hundreds of kilometers of groomed trails, but they represent a wide range of family-oriented to athletically challenging experiences in a setting of incredible natural beauty.

With the region's strong Scandinavian heritage, it was only natural that Nordic skiing took root in Northwest Wisconsin. Farmers, loggers, and settlers of Norwegian, Finnish, and Swedish extraction used cross country skis for work, recreation, and transportation dating back to the early part of the twentieth century.

Much of the area's "modern" Nordic skiing heritage can be attributed to the late Tony Wise and the development of Telemark Resort in Cable. Wise was one of those larger than life characters whose accomplishments helped elevate cross country skiing to a much higher level of awareness in the Midwest and the country. He was the former owner of Telemark Resort which, when started in 1947, was one of the first downhill ski areas in the Midwest. As such, it quickly became a hot spot for winter sports in the area. Wise also recognized the potential for cross country skiing at Telemark; a system of trails was laid out and Telemark began to make its mark in the world of cross country skiing.

To further promote Telemark Resort and its cross country ski trails, Wise also went on to create the American Birkebeiner cross country ski marathon. Starting with only 54 skiers in 1973, it has grown to enormous proportions and now attracts over 10,000 skiers. The American Birkebeiner Ski Trail, originally created specifically for this event, has become the most significant cross country ski trail in the U.S.

Landmark dates in the history of cross country skiing in Northwest Wisconsin include 1975 when the United States Cross Country Ski Team including Bill Koch-who would later go on to win a silver medal in the 1976 Olympics-came to Telemark to train, 1978 when the first World Cup cross country ski races were held on the Telemark Trails, and also that year the Worldloppet League, an affiliation of international cross country ski marathons, was formed by Tony Wise at Telemark.

Not long after Wise undertook his efforts to develop the Telemark Trails, cross country ski trails began springing up all across Northwest Wisconsin with many developed by the U.S. Forest Service in the surrounding Chequamegon-Nicolet National Forest. After an auspicious beginning, it wasn't long before the landscape was dotted with numerous trails of all sizes and descriptions, most of which continue to offer pleasant and challenging cross country skiing opportunities today.





Snowshoeing is just about as silent a "silent sport" as you can find. The soft sound of your snowshoes packing the snow and your own heartbeat are about all one can hear as you make your way through the woods in the deep snow of our long Northwest Wisconsin winters. But where does one go to enjoy this increasingly popular winter sport? Unlike cross country skiing, developed

snowshoe trail systems are still evolving across the region. We are fortunate, however, to have many excellent places to explore here in the wilds of Northwest Wisconsin.

Of course, the real die-hard adventurer doesn't even need a trail and can just head out into any tract of undeveloped land. For you, vast county forests and National Forest lands will provide ample opportunity to explore. Existing hiking and nature trails also offer fantastic snowshoeing options, many through deep woods in remote areas with others close to towns or major highways.

From the easy and rolling to trails that take you through some of the most rugged terrain in the region, there is a trail for everyone.

The quiet, the healthful exercise and fresh air, or the intimacy

with wildlife and the forest – all good reasons to try snowshoeing in Northwest Wisconsin. It doesn't take any special skills, but the rewards are many. We hope you enjoy your snowshoeing experience here in Northwest Wisconsin and come back often to explore other parts of the region. Good snowshoeing to you!



4





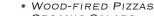


800-794-2204 www.garmischresort.com info@garmischresort.com

THE RIVERS EATERY

MOGASHEEN

COOL FOOD. COOL SPACE. COOL PEOPLE.



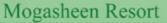
• ORGANIC SALADS

23040 GARMISCH RD. CABLE, WI 54821

ROUD TO OFFER THE FINEST II

- MICROBREWS
- ORGANIC WINES

IN THE IDEAL MARKET, DOWNTOWN CABLE, WISCONSIN WWW.THEIDEALMARKET.COM • 715-798-3123



Year-round family resort with cozy cottages Indoor heated pool, sauna & game room Namakagon Ski Trail near your cottage 715.794.2113 mogres@cheanet.net



Accommodations

AMERICA'S BEST VALUE INN

1044 North State Hwy 27. Hayward WI 54843 715/634-2646 • www.haywardlakesabvi.com AMERICINN

15601 U.S. Hwy 63 Hayward, WI 54843 • 715/634-2700

ASHLAND COUNTY TOURISM

805 Lakeshore Drive W. • Ashland, WI 54806 800/284-9484 www.travelashlandcountv.com

BAYFIELD COUNTY TOURISM

Box 832 Courthouse • Washburn, WI 54891 715/373-6125 info@travelbayfieldcounty.org www.travelbayfieldcounty.com

CABLE AREA CHAMBER OF COMMERCE

P.O. Box 217 • Cable, WI 54821 800/533-7454 • info@cable4fun.com www.cable4fun.com

CHIPPEWA COUNTY TOURISM

10 S. Bridge St. • Chippewa Falls, WI 54729 866/723-0333 • www.chippewacounty.com CRESTHILL RESORT

10850 N. Stewart Rd. Hayward, WI 54843 • 715/462-9911 wilson@cresthillresort.com www.cresthillresort.com

GARMISCH RESORT

23040 Garmisch Rd Cable WI 54821 800/794-2204 · info@garmischresort.com www.garmischresort.com

HAYWARD LAKES VISITOR **& CONVENTION BUREAU**

P.O. Box 1055, Hayward, WI 54843 715/634-4801 • 800/724-2992 www.haywardlakes.com

MOGASHEEN RESORT

23380 Missionary Point Rd. Cable, WI 54821 • 715/794-2113 moares@cheanet.net www.mogasheen.com

POLK COUNTY **INFORMATION CENTER**

Hwy 35 S. • St. Croix Falls.WI 54024 800/222-7655 · 715/483-5817 info@polkctytourism.com www.polkcountytourism.com

PRICE COUNTY TOURISM

126 Cherry St., Room 9 • Phillips, WI 54555 800/269-4505 · tourism@co.price.wi.us www.pricecountywi.net

WASHBURN COUNTY TOURISM

122 N. River Street • Spooner, WI 54801 800/367-3306 tourism@washburncounty.org www.washburncountv.org

WESTERN UPPER PENINSULA **CONVENTION & VISITOR** BUREAU

West US Hwy 2 • Ironwood MI 49938 906/932-4850 · bigsnow@westernup.info www.westernup.info



NEW MOON SKI SHOP

15569 US Hwy 63 N • Hayward, WI 54843 715/634-8685 · www.newmoon.com

OUT THERE

502 North Main • Rice Lake WI 54868 715/234-4505 • 715/234-1938 info@outthere.com · www.outthereshop.com



BACKROADS COFFEE & TEA

123 W. 2nd St. • Hayward, WI 54843 715/634-4950, www.backroadscoffee.com

DELTA DINER

14385 County Hwy H • Delta, WI 54856 715//372-MMMM

eat@deltadiner.com · www.deltadiner.com

GARMISCH RESORT

23040 Garmisch Rd. Cable, WI 54821 800/794-2204 · info@garmischresort.com www.garmischresort.com

THE RANCH

10590 N Ranch Rd. • Hayward, WI 54843 715/634-2090 www.haywardsoriginalsteakhouse.com

THE RIVERS EATERY

Downtown Cable • 715/798-3123 www.theidealmarket.com

ALL BUSINESSES LISTED ARE PARTICIPANTS IN THE NORWISKI CROSS COUNTRY SKI AND SNOWSHOE PROGRAM. FOR ADDITIONAL LODGING AND EQUIPMENT SERVICES PLEASE CONTACT THE LOCAL CHAMBER OF COMMERCE.



Cross Country Ski tráil quide

TRAIL NUMBERS CORRESPOND TO TRAIL MAP ON PAGES 12 & 13

1. ABR TRAILS

E5299 Pioneer Rd. • Ironwood, MI 49938 906/932-3502 info@abrski.com • www.abrski.com 70 km of numerous loops, easy to most difficult, skate/classic and classic only.

2. AFTERHOURS SKI TRAIL

Brule River State Forest Ranger Station Rd. • Brule, WI 54820 715/372-5678 22 km of trails beginner to advanced. Classic and skating.

3. AMERICAN BIRKEBEINER TRAIL

American Birkebeiner Ski Foundation P.O. Box 911 • Hayward, WI 54843 715/634-5025 birkie@birkie.com • www.birkie.com Cable to Hayward-70 km point-to-point plus 5 km series of looped trails at 00 trailhead.

4. ASHLAND SKI TRAIL

Ashland Ski Trails Association 1121 19th Ave. W • Ashland, WI 54806 djwherritt@gmail.com Four loops with connecting trails. 5 km total trail. Groomed for skating and classic. Additional 5 km of trail on golf course.

5. BALSAM BRANCH XC SKI TRAILS

Nordic Ski Club of Amery Amery, WI 54001 • 715/268-7565 11 km of trails groomed for classic and skating.

6. BEAR CROSSING SKI TRAILS

Jim/Lori Livingston • Medford, WI 54451 715/785-7564 • jljam@midway.tds.net Nine looped trails that total 4 miles. Hilly trails north, flat trails south.

7. BEAVER BROOK SKI TRAIL

Hwy 70 E • Spooner, WI 54801 esolutions2@hotmail.com Ten km of classic groomed trails, plus ungroomed snowshoe & backcountry trails.

8. BLUE HILLS TRAIL

Blue Hills Trails Association, Inc. P.O. Box 251 • Bruce, WI 54819 800/535-7875, bluehills@centurytel.net www.bluehillstrail.com 20+ miles of trails groomed for classic and skating. Many intersecting loops allow for tours of various configurations.

9. BRANDT PINES SKI TRAIL

Governor Knowles State Forest Box 367 • State Hwy, 70 Grantsburg, WI 54840 • 715/463-2898 Gentle to moderately rolling trails through woodlands.

10. CAMP FOREST SPRINGS TRAILS

N8890 Forest Lane Westboro, WI 54490 • 715/427-5241 www.campforestsprings.org 18 km of trails groomed for skating and striding. Great terrain and regular trail grooming. Also a ski hill, tubing hill, ice rink, snowshoe trails, rentals and free PSIA-certified instruction on Sunday afternoons.

11. CAMPUS TRAIL

Friends of the Campus Trail/Taylor County Parks & Recreation Medford, WI 54451 Approximately 1.88 km groomed for classic and skating. Outer loop-1 km, Inner loop-.88 km.

12. COON LAKE TRAIL

Viking Ski Club of Frederic Frederic, WI 54834 • 715/327-4158 5.3 km groomed for skating and classic with segments of easy and intermediate difficulty and one series of steep, more difficult loops.

13. COPPER FALLS STATE PARK

Copper Fall State Park Mellen, WI 54546 • 715/274-5123 benjamin.bergey@wisconsin.gov Two original classic ski trails of 4 km and 2.8km with shorter cut-offs and newer skate trails of 8 km and 2.5 km with scenic overlooks of the Bad River Valley. Easy to Intermediate. Multi-use snowshoe trails of 4 km and 1.5.

14. DOUGLAS COUNTY SKI TRAIL

Douglas County Convention & Visitors Bureau Superior, WI 54880 • 800/942-5313 chamber@superiorchamber.org www.superiorchamber.org Three trails of 5 to 11 km skating and one 4.1 km classic trail.

15. DRUMMOND SKI TRAILS

Drummond Area Ski Trails Association Drummond, WI 54232 • 715/739-6654 Seven trails, 2.6 to 9 km with multiple options to combine for a lengthy ski. Classic only.

16. FLAMBEAU HILLS TRAIL

W1424 Cty. Hwy. W, Winter, WI 54896 Flambeau River State Forest W1613 Cty. Hwy. W, Winter WI 54896 715/332-5271 • 800/269-4505 27 km - Scenic views with mostly easy to moderate skiing. Three-sided warming shelter on upper loop. Groomed for skating and classic.

17. FORT FOLLE AVOINE SKI TRAIL

Danbury, WI • 715/866-8890 www.burnettcounty.com www.theforts.org Five km of trails along the Yellow River taking you to historic cultural sites including a fur trading post, Woodland Indian village and the Karlsborg School and Palmer House. Trails groomed for classic skiing are beginner to intermediate level.

18. HATCHERY CREEK PARK

Fish Hatchery Road, Hayward, WI P.O. Box 1175 • Hayward, WI 54843 715/634-8685 1.15 km, 1.9 km, 4 km loops groomed for skating or classic. All trails are lighted from dusk to 10 p.m. Trails connect to American Birkebeiner Trail.

19. HAYWARD RECREATIONAL FOREST TRAILS

County Hill Rd. - two miles west of Hayward.

6 km of ski, bike, and hiking trails over rolling terrain with one relatively flat loop and one steeper and hillier segment. Groomed for classic and skating. Pet-friendly -under owner's control. Heated shelter and sledding hill. 715/634-4123, 715/638-2599, http:// www.townofhayward.com/planningcommission/recreational-forest-plan

20. HAYWARD HOSPITAL SKI TRAILS

Hayward Area Ski Trails Association (HASTA), P.O. Box 1175 Hayward, WI 54843 • 715/634-8685 Two easy loops of 2 km and 3 km, close to the city of Hayward.

21. HEARTWOOD CONFERENCE CENTER & RESORT TRAILS

N10884 Hoinville Drive • Trego, WI 54888 800/577-4848 info@heartwoodconferencecenter.com www.heartwoodconferencecenter.com A wide range of trails with a good variety of degree of difficulty and distance.

22. HICKORY RIDGE XC SKI TRAIL

Chippewa County Forest and Parks P.O. Box 482 Chippewa Falls, WI 54729 715/726-7880 14.2 km of trails in 3 loops in Bloomer. Challenging with rolling to steep terrain around numerous lakes. 2 warming shelters on trail.

23. HIGH POINT TRAIL

W3206 Cty. Rd. RR, Ogema, WI 54459 High Point Village Resort • 715/767-5287 Price County Tourism - 800/269-4505 tourism@co.price.wi.us www.pricecountywi.net 14 km - Over some of the hilliest terrain in the state. Groomed for skating and classic. Lighted night skiing on Wednesdays or by appointment. Snowshoeing permitted on ungroomed side of trail.

24. HOLY CROSS TRAIL

N11901 Holy Cross Trail Road Phillips, WI 54555 Price County Tourism • 800/269-4505 tourism@co.price.wi.us www.pricecountywi.net 9.6 km - Moderate hilly and rolling terrain through a variety of forest types. Very scenic. Excellent family tour. Groomed for classic only. Snowshoeing permitted on ungroomed side of trail.

25. INTERSTATE PARK TRAILS

Interstate State Park St. Croix Falls, WI 54024 715/483-3747 • foxj@dnr.state.wi.us Six trails, mostly beginner to intermediate, 1.6 to 4.8 km.

26. JERRY JAY JOLLY PIKE'S CREEK TRAIL

Bayfield County Forest Courthouse/Box 832 Washburn, WI 54891 715/373-6338 2 km classic trail through very scenic ravine and forest (no fee required). Snowshoeing encouraged. Connects to 40 km Mt. Ashwabay Trail System (trail pass required; see description below).

27. LADYSMITH H.S. LIGHTED XC TRAIL

Rusk County Tourism 205 W. 9th St. S • Ladysmith, WI 54848 715/532-7246 A warming house and 1.6 km lighted loop groomed for skating and classic.

An additional .6 km trail is groomed on the Athletic Field. Cross Trail -.2 km cuts across lighted trail.

28. LEISURE LAKE TRAIL

National Park Service St. Croix Scenic Riverway Trego, WI 54888 • 715/635-8346 Two classic groomed loops of 2.7 and 3.2 km.

29. MECCA TRAILS

MECCA, P.O. Box 76, Mercer, WI, 54547. kellym@skimecca.org, www.skimecca.org Numerous loops from 3 to 8 km. Total of 20 km groomed for striding and 10 km groomed for skating. Easy to moderate difficulty.

30. MONTREAL TRAIL

MECCA, P.O. Box 76, Mercer, WI, 54547. kellym@skimecca.org, www.skimecca.org. 15 km, classic only through pleasantly hilly terrain.



Cross Country Ski Íráil Guide

TRAIL NUMBERS CORRESPOND TO TRAIL MAP ON PAGES 12 & 13

31. MT. ASHWABAY/JERRY JOLLY TRAIL SYSTEM

Ski Hill Rd. • Bayfield, WI 54814 715/779-3227 • www.mtashwabay.org 40 km of classic and skate trails from beginner to expert. Snowshoeing is encouraged on the side of the trail. Access from Mt. Ashwabay Ski Area (at top of Ski Hill Rd, Bayfield), or from the Jerry Jolly Trailhead (2.4 miles west on Star Route). Heated chalet at Mt. Ashwabay with bathrooms and water as well as a bar and concessions. Adults \$10, Jr./Sr. \$8. Self-pay if staff are not present or when entering from the Jerry Jolly Trailhead.

32. MT. VALHALLA-VALKYRIE AND TEUTON SKI TRAILS

USFS Washburn District 113 E. Bayfield St.,Washburn, WI 54891 715/373-2667 Two sets of trails: Teuton - three loops 3.5 to 6.6 km, more/most difficult, skate/ classic; Valkyrie - three loops 1.7 to 10 km, easy to more difficult, classic only.

33. MUKWONAGO SKI TRAIL

USFS Great Divide District 10650 Nyman Ave. Hayward, WI 54843 715/634-4821 Loops of 2.2, 4.4, 7.5, 13.6 km. Groomed for skating and classic.

34. NAMEKAGON SKI TRAIL

Mogesheen Resort 23380 Missionary Pt. Rd. Cable, WI 54821 • 715/794-2113 mogres@cheqnet.net Loops of 1.7, 2, and 3.3 km. Easy/ Intermediate. Groomed classic only.

35. NEWMAN SPRINGS TRAIL

Hwy. 182, Park Falls, WI 54552
Chequamegon-Nicolet National Forest 1170 So. 4th Ave., Park Falls, WI 54552 715/762-2461
Price County Tourism • 800/269-4505 tourism@co.price.wi.us www.pricecountywi.net 11.2 km - Scenic, easy to difficult trails. Groomed for Classic only. Snowshoeing permitted on ungroomed side of trail.
36. NORDIC WOODS SKI TRAIL

Washburn County Forest, 850 W.

Beaverbrook Ave., Spooner, WI 54801 715/635-4490

10.7 km of trail. Generally intermediate level. Half is groomed classic only and the rest is groomed for skating and classic. There is also short beginners loop.

37. NORTH END SKI TRAILS

North End Ski Club P.O. Box 192 • Cable, WI 54821 715/798-3599

www.norwiski.com/northend One 12.5 km loop with two shorter cutoffs, skating and classic, and a 12 km classic-only trail. Degree of difficulty: Intermediate.

38. PALMQUIST FARM TRAIL

N5136 River Rd., Brantwood, WI 54513 800/519-2558 or 715/564-2558 www.palmquistfarm.com 37.6 km - Beginner to intermediate trails. Groomed for skating and classic. Snowshoeing permitted on ungroomed side of trail.

39. PATTISON PARK TRAIL

Pattison State Park Superior, WI 54880 • 715/399-3111 Three connecting loops from 2.4 to 6.9 km.

40. PENOKEE MOUNTAIN

SKI TRAILS USFS Great Divide District 10650 Nyman Ave. Hayward, WI 54843 715/634-4821 8.6 km/most difficult, 5.1 km/more difficult, 3.2/more difficult. Classic only.

41. PERKINSTOWN SKI & SNOWSHOE TRAIL

USFS Medford District Medford, WI 54451 • 715/748-4875 Two sets of loops: West - 4.1 to 12.5 km, more/most difficult; East - .8 to 3.3 km, easy/more difficult. Skating and classic.

42. PHILLIPS SCHOOL FOREST TRAIL

N9199 N. Worcester Rd., Phillips, WI 54555 Price County Tourism • 800/269-4505 tourism@co.price.wi.us www.pricecountywi.net 5.6 km - Winds through diverse forest and open meadow. Gently rolling to steep hills. Groomed for classic and skating. Something for every skill level. Snowshoeing permitted on ungroomed side of trail.

43. RIB LAKE SKI TRAILS

Rib Lake Ski & Snowshoe Club Rib Lake, WI 54470 715/427-5676 • www.skiriblake.com 25 miles of diverse trails plus a two-mile beginner's loop.

44. RICE LAKE SKI TRAIL

1800 College Drive., UWBC Campus, Rice Lake Rice Lake Ski Trail Association info@ricelakenordic.com www.ricelakenordic.com *3km of lighted skiing on flat terrain. Groomed for classic and skating.*

45. ROCK LAKE TRAIL

USFS Great Divide District 10650 Nyman Ave. Hayward, WI 54843 • 715/634-4821 Loops of 1.8, 2, 4, 7, 11.5, and 16 km. Singletrack classic only. More difficult.

46. ROCKMAN'S WOODS TRAIL

Barron Area Nordic Ski Trail Association 715/416-0672 http://bantatrails.wordpress.com/ 3.6 km of ski trails through a mature oak-maple forest and 1.9 km of open field skiing and 1.5 miles of snowshoe/ winter hiking trails. Trails are located on the south side of Barron. adiacent

to the high school. 47. SEELEY SKI TRAIL

Seeley Ski Club P.O. Box 505 • Hayward, WI 54843 715/634-6449 5 km and 7.5 km loops/skating and classic. Dogs welcome.

48. SISTER'S FARM TRAILS

Rusk County Tourism 311 Miner Ave. E. Suite N133 Ladysmith, WI 54848 715/532-7246 jbrekkekurz@centurytel.net www.ladysmithtrails.org www.ruskcounty.com Three loops totaling 5.6 km with short interconnecting trails.

49. SOLBERG LAKE/ SQUAW CREEK TRAIL

Hick's Landing Rd. Phillips, WI 54555 Price County Tourism • 800/269-4505 tourism@co.price.wi.us www.pricecountywi.net 5.4 km- Gently rolling trail - perfect for beginners. Classic only. Snowshoeing permitted on ungroomed side of trail.

50. SPOONER CITY TRAIL

College Street, Spooner, WI 54801 715/635-2434 Six km of beginner, intermediate and advanced trails.

51. STOWER SEVEN LAKES TRAIL

Amery, WI 54001 800/222-7655 www.polkcountytourism 14 mile trail for cross country skiing, groomed for both classical and skating and open for snowshoeing.

52. SUPERIOR MUNICIPAL FOREST

Douglas County Convention and Visitors Bureau Superior, WI 54880 715/395-7270 info 715/395-7299 conditions vacation@superiorchamber.org www.superiorchamber.org Five trails with shorter cut-offs -1 km to 10 km, beginner to advanced, skate/classic.

53. TELEMARK RESORT SKI TRAILS

Telemark Resort, Cable, WI 54821 The status of the trails was unknown at press time.

54. TIMBERLAND HILLS SKI TRAILS

Cumberland Area Ski Touring Association P.O. Box 1046 • Cumberland, WI 54829 715/822-3727 www.timberlandhills.com 24 km of trails. Rolling to hilly. Groomed for skating and classic. 2.5 km of lighted trail.

55. TIMM'S HILL TRAIL

W3206 Cty. Rd. RR, Ogema, WI 54555 tht.info@timmshilltrail.com www.timmshilltrail.com Price County Tourism • 800/269-4505 tourism@co.price.wi.us www.pricecountywi.net 16.1 km - This trail connects the High Point Trail at Timm's Hill in Ogema to the Rib Lake Nordic Ski Trail. The south end of the trail is fairly flat and gets progressively hillier offering more of a challenge for the intermediate to advanced skier. Groomed for classic and skating. Snowshoeing permitted on ungroomed side of trail.

56. TOMAHAWK LAKE SKI TRAIL

Town of Barnes 3360 Cty Hwy N · Barnes, WI 54873 715/795-2782 Two loops 2.7 and 7 km with cut-off, easy to more difficult, classic only.

57. TOTOGATIC TRAIL

Washburn County Forest 850 W. Beaverbrook Ave. Spooner, WI 54801 • 715/635-4490 Four loops: 3.8, 7.4, 8.6, and 7 km. Easy to advanced. Groomed single track classic.

58. TRADE RIVER TRAIL

Viking Ski Club of Frederic Frederic, WI 54834 • 715/327-4158 8 km of trail groomed for classic and skating. Easy rolling trails.

59. TREGO LAKE SKI TOURING TRAIL

National Park Service St. Croix Scenic Riverway Trego, WI 54888 • 715/635-8346 Three loops - 1.5 to 2 km, beginner to advanced, classic only.

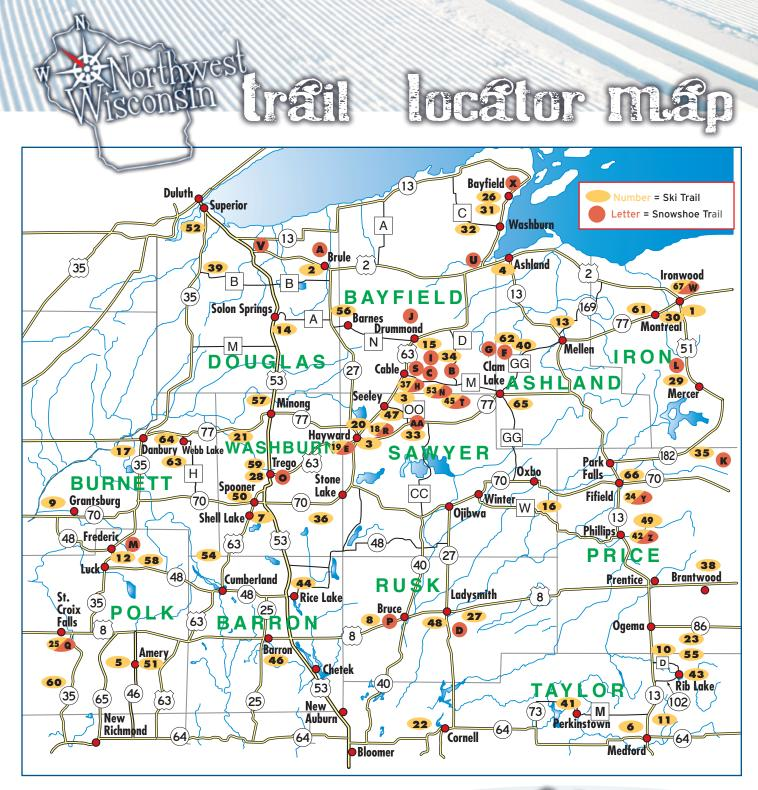
60. TROLL HOLLOW AT TROLLHAUGEN SKI & SNOWBOARD AREA

2232 100th Ave. • Dresser, WI 54009 800/826-7166 x223 www.trollhaugen.com 2.5 km classic and skating on man-made snow. Great early season option.

61. ULLER TRAIL

1

MECCA • P.O. Box 371 Mercer, WI 54547 • 715/476-2240 18 km point to point and 4.5km and 3.5km spur trails, classic only through hilly and remote terrain.



More detailed information including downloadable maps can be found at:

12

ß

norwiski.com

SKI TRAILS CONTINUED FROM PAGE 11

62. VEIKKO SKI TRAIL

USFS Great Divide District 10650 Nyman Ave. Hayward, WI 54843 • 715/264-2511 Point-to-point trail, approximately 5 km. Backcountry/ungroomed.

63. VOYAGER VILLAGE SKI TRAIL

www.voyagervillage.com Groomed for skating and classic. Snowshoeing on golf course terrain.

64. WEBB LAKE AREA SKI TRAIL

www.burnettcounty.com Three trails of 2, 2.5 and 4.2 km through aspen, oak and pine forests.

65. WEST TORCH RIVER

SKI TRAIL USFS Great Divide District 10650 Nyman Ave. Hayward, WI 54843 • 715/634-4821 1.3, 2.7, 5.9 and 8.1 km loops. Generally flat and easy. Ungroomed.

66. WINTERGREEN TRAIL

Hwy. 70, Park Falls, WI 54552 Chequamegon-Nicolet National Forest 1170 So. 4th Ave., Park Falls, WI 54552 715/762-2461 Price County Tourism • 715/269-4505 tourism@co.price.wi.us www.pricecountywi.net 1.5 km - Gentle enough for the intermediate skill level, yet challenges the experienced. Groomed for classic and skating. Warming hut at trailhead

and shelter on the trail. Snowshoeing permitted on ungroomed side of trail.

67. WOLVERINE NORDIC

Wolverine Nordic Ski Club 1312 Cloverland Dr., Ironwood, MI 49938 906/932-5858 www.wolverinenordic.com 27 km of skate and classic trails from easy to most difficult. Snowshoeing also.

TRAIL NUMBERS CORRESPOND TO TRAIL MAP ON PAGES 12 & 13

1.01

S and

A. BAYFIELD ROAD SNOWSHOE TRAIL

A 2.25 mile hike located 3 miles north of Brule. Along this historic route the first road between Superior and Bayfield was built in 1870.

B. DIAMOND LAKE SNOWSHOE HIKE

Loops of 1.25, 2, and 3.6 miles offer a variety of options over moderate terrain on walking trails located near Diamond Lake in Grand View.

C. FOREST LODGE NATURE TRAIL

715/798-3890 • www.cablemuseum.org These two idyllic hikes are managed by the Cable Natural History Museum and located in the town of Namakagon.

D. FLAMBEAU MINE TRAIL

Rusk County Tourism • 311 Miner Ave. E. Suite N133 • Ladysmith, WI 54848 • 800/535-7875 2.5 miles of generally flat trails through grassland, woodland and forest habitats.

E. HAYWARD RECREATIONAL FOREST TRAIL



miles west of Hayward.] 2 km of narrow easy to moderate trail. Pet-friendly-under owner's control. Heated shelter and sledding hill. 715/634-4123, 715/638-2599, http://www. townofhayward.com/ planning-commission/ recreational-forest-plan

14

County Hill Rd. - two

F. MORGAN FALLS/ ST. PETER'S DOME

The Morgan Falls area in Marengo offers several snowshoe hikes, including St. Peter's Dome (with a terrific view from the top), Canyon Creek and the Veikko Trail. There is a U.S. Forest Service parking fee at the trail head.

G. NORTH COUNTRY TRAIL MARENGO RIVER SEGMENT

Located in the Marengo Semi-Primitive Area, this segment of the North Country Trail offers excellent views of the surrounding countryside, plus a glimpse back in history as it was once home to a small settlement of Swedish families during the early 20th century.

H. NORTH END SNOWSHOE TRAILS

715/798-3599 www.norwiski.com/northend Three loops from a 1.1 km hike to hikes of over 6 km, make up this mapped and well-marked trail system starting from the North End Trail Head near Cable.

I. PORCUPINE LAKE WILDERNESS

The Porcupine Wilderness in Drummond is a 4,443 acre federally designated Wilderness Area and includes a portion of the North Country National Scenic Trail. Point-to-point hikes of 6.9 miles with shorter options are available.

J. RAINBOW LAKE WILDERNESS

The 6,000-acre Rainbow Wilderness is located in Drummond and is traversed from northwest to southeast by the North Country National Scenic Trail. The total distance is 6.4 miles, pointto-point.

K. ROUND LAKE DAM TRAIL

W716 Forest Lake Road 535A Park Falls, WI 54552 Chequamegon-Nicolet National Forest 1170 So. 4th Ave., Park Falls, WI 54552 715/762-2461 / www.pricecountywi.net Price County Tourism - 800/269-4505 A historic logging dam once used to drive timber down the South Fork of the Flambeau River is the focal point of this trail. A hike of up to 15 km/9.3 miles is possible. Parking fee required.

L. SCHOMBERG PARK SNOWSHOE TRAIL

Iron County Development Zone (715)561-2922 Hwy 51, about half way between Mercer and Hurley. www.ironcountywi.com Two loops of .85 and 1.7 miles through easy terrain and a variety of forest types.

M. SOMERS LAKE SNOWSHOE TRAIL

115/485-9294 • 800/222-7655 Located 3 miles east of Frederic at Somers Lake County Park. A series of three wooded loops totaling approximately five miles.

N. TELEMARK RESORT SNOWSHOE TRAILS

The status of the trails was not known at press time.

O. TREGO NATURE TRAIL

This 2.8-mile round trip hike in Trego will take you through several forest habitats offering occasional views of the beautiful Namekagon River.

P. BLUE HILLS NATURE TRAIL

Rusk County Tourism 205 W. 9th St. S Ladysmith, WI 54848 800/535-7875 • www.ruskcounty.org Located on Perch Lake Road in the Blue Hills (next to 8 on map). 1.5 km, self-guided nature trail.

Q. INTERSTATE PARK

Interstate State Park St. Croix Falls, WI 54024 715/483-3747 • foxj@dnr.state.wi.us

R. HATCHERY CREEK SNOWSHOE TRAIL

Hatchery Creek Park, Fish Hatchery Rd., Hayward. Two loops of 2 and 3.75 miles over easy to moderate, rolling terrain starting from Hatchery Creek Park. Mapped and marked. Trails follow CAMBA mountain bike trails, which are open to bikes. 715/634-6463

S. CABLE NATURAL HISTORY MUSEUM TRAIL

715/798-3890 A series of easy to moderate loops from .5 to 1.5 km near Cable.

T. ROCK LAKE SNOWSHOE TRAILS

Chequamegon-Nicolet National Forest 715/634-4821 Two mapped/marked routes of 2 & 5 miles. Easy to moderate through the deep woods. Trails follow singletrack bike trails and do not use XC ski trails. Nat'l Forest parking fee.

U. ALDO LEOPOLD LAND STEWARDSHIP TRAIL

715/685-9983 Originating from the parking lot of the Northern Great Lakes Center in Ashland, this easy, one-mile trail loops across a meadow and winds through a white pine forest. The Center is open from 9 a.m. to 5 p.m., 7 days a week. Free use of snowshoes.

V. AMNICON FALLS STATE PARK

715/398-3000 1/4 mile east of U.S. Hwy 2 on County Road U.

W. WOLVERINE NORDIC SNOWSHOE TRAILS

906/932-5358 1/4 mile east of U.S. Hwy 2 on County Road U.R

X. BAYFIELD CITY TRAILS

Bayfield Regional Conservancy 715/779-5263 • www.brcland.org The Brownstone Trail - 4.5 miles round trip. Easy walk that skirts Lake Superior shoreline.

The Big Ravine Trail - 1.8 miles round trip. Hike along the steep rim of the Big Ravine among old-growth hemlocks. Iron Bridge Trail - 3/4 mile round trip. Follow the ravine creek under the "Iron Bridge" to an overlook.

Y. HOLY CROSS TRAIL

N11901 Holy Cross Trail Road, Phillips, WI 54555 Price County Tourism • 800/269-4505 tourism@co.price.wi.us, www.pricecountywi.net 9.6 km - Moderate hilly and rolling terrain through a variety of forest types. Very scenic. Snowshoeing permitted on ungroomed side of XC ski trail and other unaroomed trails.

Z. PHILLIPS SCHOOL FOREST TRAIL

N9199 N. Worcester Rd., Phillips, WI 54555 Price County Tourism - 800/269-4505 tourism@co.price.wi.us www.pricecountywi.net 3.4 miles, winding through diverse forest and open meadow. Gently rolling to steep hills. Designated snowshoe trails.

AA. MAKWA SNOWSHOE TRAIL

00 Trailhead - Cty Hwy 00, Seeley. Out and back hike of up to 12 miles over easy to moderate, rolling terrain starting from 00 Trailhead or Mosquito Brook Trailhead, (Mosquito Brook Rd., Hayward). Use bike trail map & markings. Trails follow CAMBA mountain bike trails, which are open to bikes.



CRAFT • SWIX • TOKO

of groomed nordic trai including the world famous Birkie' Trail! ck the snow conditions on the web. Contact us Voods, Waters, World Clas forloddindeveilability. 715-634-4801 • 800-724-2992 • haywardlakes.com 10444 North State Hwy 27 Hayward, WI Americas 715-634-2646 **Best Value Inn** Continental Breakfast 🗸 Indoor Pool 🗸 Wireless Internet Value Club Members Save 15% www.HaywardLakesABVI.com Large pool and whirlpool Hot breakfast with waffles Solid construction for a Ouiet Nights rest. HAYWARD LAKE'S 15601 Hwy 63 North / Hayward WI EASt ON DIRECTIONS HIGHWAY 77 1/4 MILE JUST PAST WAL MART SERVING PHONE: (715)634-2090 At 5:00 P.M allards' La on Lake Hayward

Olkilomete

MALLARDSLANDINGHAYWARD.COM • 715/634-0910

December 2012

Dec 27-29 2013 Friday, Saturday & Saturday TUSCOBIA WINTER ULTRA

Run, ski or bike 35, 75, 150-mile distance options on the Tuscobia State Trail, selfsupported. tuscobia@gmail.com, http://tuscobia.wordpress.com.

Dec 28 2013 • SATURDAY 24TH ANNUAL DOUBLE BIRKIE

8 a.m start at Hatchery Creek Park parking lot, Hayward, WI. Leisurely ski to '00,' continue to Telemark and return south. Consider leaving drop bag with food, energy drink, dry base layers at '00'. tsplow@aol.com.

January 2014

JAN 11 2014 • SATURDAY

Marathon, Half-Marathon and Gourmet Tour. ABR Trails to downtown Ironwood, Mich. www.sisuskifest.com.

JAN 11 2014 • SATURDAY

WINTER TRAILS DAY DEMO

Free ski and snowshoe demo plus tips & technique. 1-4 pm, Phillips School Forest, 715/339-6254, info@thecrazyloon.com, www.thecrazyloon.com.

Jan 16-17 2014 • Thursday & Friday

ABR GROOMING CLINIC

First day free 10a.m. to 2 p.m. test & view equipment; Second day is classroom 9 to noon. 906/932-3502, info@abrski.com, www.skiabr.com.

JAN 18 2014 • SATURDAY BIRKIE TOUR

"Open Track" non-competitive ski tour on the Birkie Trails. Distances of 25km & 43km, skate or classic. Start at Birkie Ridge Trailhead on Hwy. 63 from 8 - 10 a.m. 715/634-5025 birkie@birkie.com, www.birkie.com.

JAN 25 2014 • SATURDAY PHILLIPS FLURRY 5K & 10K SNOWSHOE RACE/WALK & 2014 WI STATE SNOWSHOE CHAMPIONSHIP RACE

8 - 9:30 a.m. reg. 10 a.m. start. Phillips School Forest Trail, N9199 N. Worcester Road, Phillips. Groomed ski trails and packed singletrack on rolling terrain with a few large hills. 715/339-6254, info@phillipsflurry.com, www.phillipsflurry.com.

JAN 25 2014 • SATURDAY SEELEY HILLS CLASSIC

Birkie Trail, 00 Trailhead, Seeley, 10 a.m. 22 km or 42 km, Classical technique. 715/798-3571

JAN 25 2014 • SATURDAY WINTERFEST CANDLELIGHT WALK/SKI/SNOWSHOE

6 p.m. Lake Duroy downtown Phillips. Ski, snowshoe or walk on Lake Duroy to Squaw Island & back, snowmobile parade & fireworks to follow. 715/339-4100, 888/408-4800, pacc@pctcnet.net, www.phillipswisconsin.net.

February 2014

FEB 1 2014 • SATURDAY

MT. ASHWABAY SUMMIT SKI RACE

3.5 km youth, 11 km adult freestyle and .5 km kids fun race. Mt. Ashwabay Ski Trails, Bayfield, WI. 10 a.m. 715/373-5611 • www.4hcanski.org.

FEB 8 2014 • SATURDAY

SKI-SNOWSHOE- HIKE

20th Annual 6 - 9 p.m. Flambeau Hills Ski Trail, W1613 Hwy. W, Winter. 1.8 km loop lit by 600 candles. Picnic tables and large barbecue grill near the trailhead for those who wish to cook out. Large warming fires. 715/332-5271 • freemj@ dnr.state.wi.us, http://dnr.wi.gov/topic/ StateForests/flambeauRiver/.

FEB 8 2014 • SATURDAY HAYWARD LIONS

PRE-BIRKIE Lake Hayward to Cty Hwy 00, Seeley. 26 km or 42 km freestyle. 715/634-6456 www.haywardlions.com.

FEBRUARY 8 & 9

WISCONSIN STATE HIGH SCHOOL CHAMPIONSHIPS

Telemark Resort, Cable,Wis. Saturday freestyle, Sunday classic. Start 10:00 a.m. http://www.winordicski.org.

FEB 9 2014 • SUNDAY NORTH END CLASSIC

Start & Finish: North End Trail Head, Cable. 12.5 km & 25 km. classic technique North End Ski Club 715/798-3599 www.norwiski.com/northend.

FEB 14 & 15 2014 SATURDAY & SUNDAY SNOWSHOE RENDEZVOUS

Cornell, WI

fatherthomas@fortbonsecours.org 715/667-5362 • 866/723-0331 www.fortbonsecours.org.

of Evenls

FEB 15 2014 • SATURDAY BOOK ACROSS THE BAY SKI & SNOWSHOE RACE

Start: 6 p.m. Ashland, near Hotel Chequamegon. Finish: Washburn Dock. 10 km ski and snowshoe race/trek across Chequamegon Bay. 800/284-9484, www.batb.org.

FEB 20 2014 • THURSDAY BARNEBIRKIE & BARNE SKI GAMES

Main Street, Hayward 12:30 p.m. Ages 3 -13, Free. Barne Ski Games on Main Street, Hayward after Barnebirkie. 715/635-5025, birkie@birkie.com, www.birkie.com.

Feb 20 2014 • Thursday CHEQTEL 5 & 10 K FAMILY FUN SKI

Telemark Resort, 10 km-2 p.m. • 5 km-2:15 Non-competitive event. 715/634-5025, birkie@birkie.com, www.birkie.com.

Feb 21 2014 • Friday

BARKIE BIRKIE 5K SKIJOR Main St., Hayward, 715/634-5025 birkie@birkie.com, www.birkie.com.

FEB 21 2014 • FRIDAY CHEQTEL JUNIOR BIRKIE

Telemark Resort, Cable, WI Ages 10 - 18, freestyle, classic 9 a.m. - 1 p.m., 3.5 km Free. 715/634-5025, birkie@birkie.com, www.birkie.com.

FEB 21 2014 • FRIDAY

Third annual. Teams of six people all on the same 25-foot long Giant Skis race up Main Street in Hayward. 715/634-5025, birkie@birkie.com. www.birkie.com.

Feb 21 2014 • Friday SNOWSHOE NATURE HIKE Cable Natural History Museum, 10 am,

Cable, 715/798-3890, birkie@birkie.com.

FEB 22 2014 • SATURDAY AMERICAN BIRKEBEINER

Start: Cable Union Airport, 8:20 a.m. Finish: Main Street, Hayward. 50 km-Freestyle, 54 km-Classic 715/634-5025, birkie@birkie.com, www.birkie.com.

FEB 22 2014 • SATURDAY KORTELOPET

23 km, Freestyle or Classic Start: Cable Airport, 8:20 a.m. Finish: Telemark Resort, Cable, 715/634-5025, birkie@birkie.com, www.birkie.com.

FEB 22 2014 • SATURDAY JOHNSON BANK PRINCE HAAKON 12K

Start: Cable Union Airport 10:15 a.m. Finish: Telemark Resort. Non-competitive 12 km event, 715/634-5025 birkie@birkie.com, www.birkie.com.

March 2014

March 1 2014 • Saturday

ABR TASTE OF THE TRAILS ABR Trails, Ironwood, Mich. 906/932-3502 www.abrski.com.

March 1 2014 • SATURDAY RIVERVIEW LOPPETT

10 a.m. Afterhours Ski Trails, Brule, 10 a.m. 12 km Classic and 24 km Classic and Freestyle; 4 km youth. 715/372-5995 www.brulexcski.com.

March 1 2014 • SATURDAY TIMM'S HILL TRUDGE

3 or 7 miles Snowshoe race/walk; 8-9:45 a.m. Reg., Start 10 a.m., High Point Village, W3206 Cty. Rd. RR, Ogema 715/767-5287, lyleb@centurytel.net, www.highpointvillage.com.

March 2 2014 • Sunday MT. ASHWABAY WINTER DASH

5km winter obstacle course, held at Mt. Ashwabay. www.bayfieldwinterfestival.com.

March 2 2014 • Sunday RUN ON WATER

Bayfield Winter Festival. Run from Bayfield to Madeline Island and back on Lake Superior. 715/779-5408 www.bayfieldwinterfestival.com.

March 8 2014 • SATURDAY

FAT BIKE BIRKIE

18 km and 45 km course options on the Birkie Trail. 715/634-5025, www.birkie.com.



18





FOR OVER 30 YEARS...

Celebrating All Things Cross Country Skiing.

Because it's not just a sport, IT'S A LIFESTYLE.



crosscountryskier.com

CABLE • DRUMMOND • GRAND VIEW • NAMAKAGON

2 Cable Avea

Trails. Forest. Lakes. Adventure.



JANUARY 2014

10-12 Namakagon Sno Fest
18 BirkieTour
18 Junior Olympic XC Qualifier
25 Seeley Hills Classic XC Race

FEBRUARY 2014

7-9 High School & Middle School State Cross Country Skiing Championships
9 North End Classic XC Ski Race
21 Family Snowshoe Hike
21-23 American Birkebeiner

> MARCH 2014 Hot Air Balloon Rally

7-9 8

Fat Bike Birkie

800.533.7454 · www.cable4fun.com